
Letter of Agreement

Between

NATS (En Route) PLC ("v")

And

HQ Air Command



LETTER OF AGREEMENT

between

(1) NATS (En Route) PLC ("NATS")

4000 Parkway, Whiteley, Fareham, Hampshire PO15 7FL

Airspace operated by

Scottish Control (Prestwick) ("NATS Unit")

Prestwick Centre, Fresson Avenue, Prestwick, Ayrshire, KA9 2GX

and

(2) Headquarters Air Command ("ATSU")

RAF High Wycombe, Buckinghamshire, HP14 4UF

and

(3) 78 Squadron, Swanwick ("ATSU")

Sopwith Way, Southampton, SO31 7AY

and

(4) Newcastle International Airport

Woolsington, Newcastle upon Tyne NE13 8BZ

and

(5) Teesside International Airport

Tees Valley, Darlington DL2 1LU

Together referred to as "the Parties".

Effective Date: //

1 GENERAL

- 1.1 The purpose of this Letter of Agreement is to define the ATM procedures to be applied between the Parties within the airspace as set out within Section 2 of this Agreement.
- 1.2 HQ Air Command are signatories for this LoA and will sign on behalf of:
 - 92 Squadron, Air and Space Warfare Centre (ASWC), RAF Waddington.
 - 19 Squadron, The Control and Reporting Centre, RAF Boulmer.
 - 29 Squadron, Typhoon Operational Conversion Unit, RAF Waddington.

The UK AMC shall be party to all reviews of this LoA.

- 1.3 The signatories to this Agreement are accountable for ensuring that the obligations set out by the Procedures in this Agreement are met in full.
- 1.4 This Agreement shall start on the Effective Date and shall be reviewed every 2 years for safety and applicability.

2 DESCRIPTION OF AIRSPACE

- 2.1 A map of the Airspace is contained in Annex A.
- 2.2 The lateral extent of Danger Area EGDXXX is defined in the table below.

| Danger Area | | Coordinates | Hours | Activity / Remarks |
|----------------|-----------|---|-------------------------------|---|
| EG DXXX | A B C D E | 561522.0091N 0003907.5792E 554828.3171N 0020147.5592E 542336.8487N 0012224.6980E 550309.6454N 0010229.1251W 550418.6752N 0010502.8039W thence counter-clockwise by the arc of a circle radius 21 NM centred on 550216.52N 0014123.32W to point F 551920.1891N 0012006.5646W 551609.6637N 0013433.3562W 551426.4483N 0014100.0384W 551402.9632N 0014228.5294W 552951.7065N 0023046.9369W 553928.3441N 0024211.5167W 560121.5366N 0023945.4024W 561317.0166N 0025226.3416W 563754.0691N 0024600.5643W 564943.6576N 0023058.8126W ORIGIN | By NOTAM AMC Manageable | High Energy Manoeuvres/Ordnance, Munitions and Explosives (OME)/Electrical/Optical Hazards/Unmanned Aircraft System (VLOS/BVLOS). Danger Area Activity Information Service: Scottish Information 119.875 MHz and London Information on 125.475 MHz. Booking: Military Airspace Management Cell, Tel: 01489-612495 |

2.3 The vertical extent of Danger Area EGDXXX is FL85 to FL660.

2.4 Reporting Points, as defined, applicable to this agreement are:

| RP Name | Coordinates |
|---------|----------------------------|
| TOWTE | 544421.5167N 0004001.7187W |
| ANMAZ | 543321.6097N 0000810.6188E |
| IDDEC | 542803.5881N 0000324.3851E |
| OFCOT | 570253.4703N 0024733.7877W |
| BAZNA | 541110.5989N 0012655.9339E |

3 PROCEDURES

- 3.1 The procedures to be applied between NATS and the ATSU, are detailed in the Annexes to this Letter of Agreement:
 - Annex A: Procedures
 - Annex B: Telephone Communications
 - Annex C: Abbreviations and Definitions
 - Annex D: Checklist

4 OPERATIONAL STATUS

4.1 All parties shall keep each other advised of any changes to operational facilities or any other matters which may affect the procedures specified in this Letter of Agreement.

5 REVISIONS

- 5.1 Any revision to the Letter of Agreement, excluding the Appendix and Annexes, requires the mutual written consent of the Letter of Agreement signatories or the successor to their position/roles and requires the LoA to be re-signed.
- Any revision to the Annexes of the Letter of Agreement requires the mutual written consent of the designated representatives of the signatories but does not require the LoA to be re-signed.

6 DEVIATIONS

- When necessary, the appropriate Operational Supervisor(s) may introduce, by mutual agreement, temporary modifications to the procedures laid down in the Annexes to this Letter of Agreement for a specific time period within the existing term of this Letter of Agreement.
- 6.2 Instances may arise where incidental deviations from the procedures specified in the Annexes to this Letter of Agreement may become necessary. Under these circumstances air traffic controllers are expected to exercise their best judgement to ensure the safety and efficiency of air traffic.

7 CANCELLATION

7.1 Cancellation of this Letter of Agreement by one of the signatories (or their successors) is possible at any time in relation to ongoing and significant safety related matters which have not been remedied within a reasonable period following regular consultation between the signatories.

8 INTERPRETATION AND SETTLEMENT OF DISPUTES

- 8.1 Should any doubt or diverging views arise regarding the interpretation of any provision of the present Letter of Agreement or in case of dispute regarding its application, the parties shall endeavour to reach a solution acceptable to them all.
- 8.2 Should no agreement be reached, each of the parties shall refer such dispute to the CAA for determination.

9 REQUESTING AN AMENDMENT TO THE LETTER OF AGREEMENT

9.1 Where one of the parties wishes to amend the Letter of Agreement then they will send a written request to the other party no later than 3 months' notice prior to the proposed amendment date.

10 REVIEWING THE LETTER OF AGREEMENT

- 10.1 It is the responsibility of all parties to review this Letter of Agreement at least every 2 years.
- 10.2 A review of the Letter of Agreement may be requested by any of the signatories and at any time.
- When changes are made to the LoA, the appropriate footer of either the main body, Appendix or Annex affected will be updated. In addition, Annex D shall be updated to reflect the changes.

EGDXXX LoA SIGNATURE PAGE

| SIGNED | | | |
|--|-----|--|--|
| Name: | | | |
| Position/Role: General Manager | | | |
| Unit: Scottish Control (Prestwick) | | | |
| NATS (En Route) PLC | | | |
| DATE: | | | |
| | | | |
| SIGN | NED | | |
| Name: | | | |
| Position/Role: AOC 11 Group | | | |
| Organisation: HQ Air Command, | | | |
| Royal Air Force | | | |
| DATE: | | | |
| | | | |
| SIGN | NED | | |
| Name: | | | |
| Position/Role: Officer Commanding | | | |
| Organisation : 78 Squadron, Swanwick (Military) | | | |
| DATE: | | | |
| | | | |
| SIGN | NED | | |
| Name: | | | |
| Position/Role: MATC | | | |
| Organisation: Newcastle International Airport | | | |
| DATE: | | | |
| | | | |
| SIGNED | | | |
| Name: | | | |
| Position/Role: Head of Air Traffic Services | | | |
| Organisation: Teesside Airport | | | |
| | | | |
| DATE: | | | |

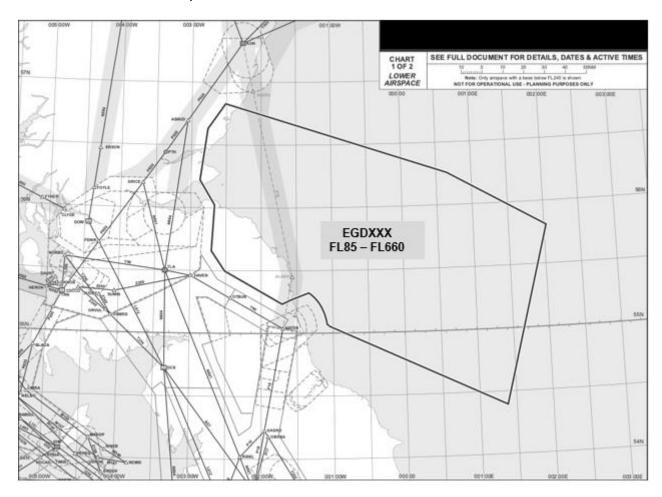
ANNEX A

PROCEDURES

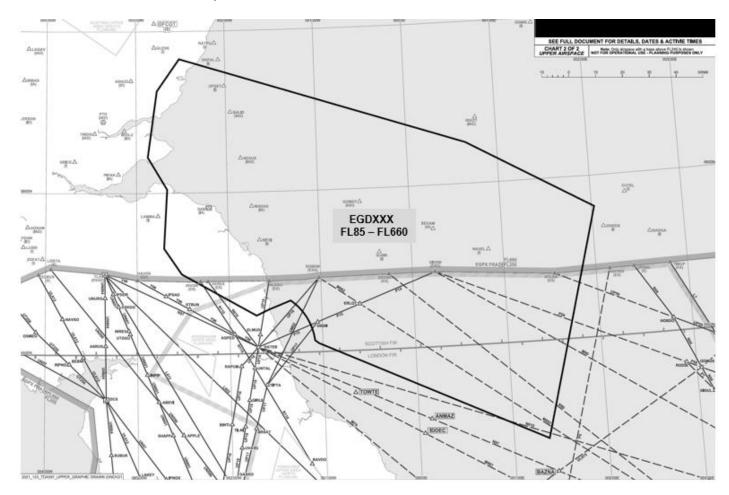
Effective: [Annex A]

A.1 Maps of the Airspace

A.1.1 Interaction with airspace below FL245



A.1.2 Interaction with airspace above FL245



A.2 Procedures

A.2.1 UK Airspace Management Cell (AMC) / Military Airspace Management Cell (MAMC)

- A.2.1.1 To ensure Flight Plan rejection for routes that cross EGDXXX during periods of activation, a Flight Planning Buffer Zone (FBZ) will be established around the DA. The FBZ will be activated by the UK AMC 15 minutes prior to DA activation until 15 minutes after de-activation, via the UK Airspace Usage Plan (AUP). All FBZ are described in the same way as the parent Danger Area with the additional suffix 'Z' added to the end i.e. EGD XXXZ.
- A.2.1.2 The lateral and vertical extent of the Flight Plan Buffer Zone associated with EGDXXX is defined in the table below.

| FBZ | Coordinates | | Level | Hours | Activity / Remarks |
|---------|-------------|--|--------------|-------------------|------------------------|
| EGDXXXZ | Α | 561955.4146N 0004252.0974E | As per | By NOTAM | For IFR Flight |
| | В | 555153.9614N 0020853.7461E | AUP / UUP | AMC Manageable | Planning Purposes only |
| | С | 554846.9201N 0021107.6136E | | | |
| | D | 542003.3899N 0012939.0748E | | | |
| | E | 541805.3570N 0012216.5063E | | | |
| | F | 545851.4440N 0010700.5120W | | | |
| | G | 550148.62N 0011335.66W | | | |
| | | thence counter-clockwise by the arc of a circle radius 16 NM | | | |

| | centred on 550216.52N |
|---|----------------------------|
| | 0014123.32W to point H |
| | |
| Н | 551337.5504N 0012146.7774W |
| I | 551133.9998N 0013108.0005W |
| J | 550954.9997N 0013719.0011W |
| K | 550825.5211N 0014255.7560W |
| L | 552605.9989N 0023654.9989W |
| М | 553804.9992N 0025110.9991W |
| N | 560008.0010N 0024849.0007W |
| 0 | 561214.4031N 0030145.0802W |
| Р | 563946.7766N 0025440.0618W |
| Q | 565354.7506N 0023645.0242W |
| R | 565458.2490N 0023110.3455W |
| Α | ORIGIN |

- A.2.1.3 The UK AMC / MAMC shall undertake all booking, activation and deactivation activities associated to EGDXXX and associated FBZ. Furthermore, the Civil and Military Airspace Managers shall be responsible for the Pre-tactical Airspace Management (ASM Level 2) procedures as set out within CAP 740.
- A.2.1.4 All activations of EGDXXX and associated FBZ shall be undertaken by the UK AMC via the publication of the Airspace Utilisation Plan (AUP) as well as associated NOTAMs in accordance with extant procedures.
- A.2.1.5 Booking requests for activation shall be made no later than 0900 local at D-1 by the ASWC/29 Sqn to the MAMC.
- A.2.1.6 Deactivation of EGDXXX will be undertaken by the AMC via the Updated (Airspace) Utilisation Plan (UUP), if UUP parameters are met, and subsequent NOTAM cancellation process, following confirmation by 78 Sqn, Swanwick (Military) Level 3 Management (L3M).
- A.2.1.7 Existing procedures associated with AUP and UUP promulgation will be adhered to for the purposes of notification of activity timings.

Notes: Once cancellation and hand back of airspace has been undertaken it cannot be reversed or amended.

The L3M hand back of de-activated DA's and subsequent NOTAM action as well as the tactical use of such airspace is not affected by the publication of the UUP.

A.2.2 Suppression of Adjacent Danger Areas

- A.2.2.1 To assist in the safe and efficient flow of traffic, the UK AMC will undertake suppression of specified Areas, as set out in Paras A.2.2.3 and A.2.3.1. This will enable GAT to FPL and operate along Conditional Routes (CDRs), Free Route Airspace and notified Flight Plan Direct Routings (DCTs) which avoid EGDXXX.
- A.2.2.2 Suppression of these areas shall ensure that they are unavailable for booking by any military agency during EGDXXX activation periods.

A.2.2.3 Specified Danger Areas – See UK AIP ENR 5.1.

EG D323 - (Southern MDA) A, B, C, D E, F, G, H, J, K, L, M, N, P, Q, R

EG D613 - (Central MDA) A, B, C, D

EG D513 - (Druridge Bay) A, B, C

EG D412 - (Staxton)

EG D712 - (Northern MDA) A, B, C, D

A.2.3 Suppression of Adjacent Un-Specified Areas

A.2.3.1 In addition to the Danger Areas specified in Para A.2.2.3; Fast Jet Areas (FJA) North, South and South East, associated to Exercise Joint Warrior, will not be available for activation during periods of EGDXXX activation.

A.2.4 Temporal Buffers

- A.2.4.1 Temporal buffers shall be applied between DA specified in Paras A.2.2.3 and A.2.3.1 and EGDXXX activity periods to allow GAT to reconfigure to alternating airspace configurations and thus ensure FPL acceptance and safe segregation of airspace structures for military use.
- A.2.4.2 The following temporal buffers shall be applied:

DA and FJA to EGDXXX Activity: Minus and Plus 1hr

Timeline example based on EGDXXX activity between 09:00 and 12:00 UTC:

| Prior to 08:00 | • D323 / D613 / D513/ 412 / 712 / FJA available for activation |
|-------------------------|--|
| At 08:00 | D323 / D613 / D513 / D412 / 712 / FJA Suppressed and unavailable for reservation |
| At 08:45 | • FBZ Active EGDXXXZ |
| Between 09:00 and 12:00 | • EGDXXX Active |
| At 12:00 | • EGDXXX In active |
| At 12:15 | • FBZ Deactivated EGDXXXZ |
| At 13:00 | • D323 / D613 / D513 / D412 / 712/ FJA Become available for reservation |

A.2.5 **USAFE Refueler Route**

A.2.5.1 The track of the USAFE Refueler route conflicts with EGDXXX. During periods of EGDXXX activity the MAMC shall ensure that requests for activation of the USAFE Refueler route are highlighted to ASWC / 29 Sqn as early as possible to enable timing deconfliction to take place between ASWC and the European Central Altitude Reservation Facility (EUCARF).

A.2.5.2 **DA Deactivation**

EGDXXX is considered a Managed Danger Area (MDA) and may be deactivated:

- 1. On receipt of a NOTAM by Scottish Control (Prestwick);
- 2. On receipt of an email by the Scottish Control (Prestwick) Date Technical Support (DTS) or Scottish Control (Prestwick) Operational Supervisor (OS) from MAMC;
- 3. On receipt of an email by the Scottish Control (Prestwick) DTS or Scottish Control (Prestwick) OS from Swanwick (Military).

- A.2.6 Scottish Control (Prestwick).
- A.2.6.1 Scottish Control (Prestwick) will manage the safe and efficient flow of GAT around EGDXXX by use of existing route structures, Free Route Airspace, or available Flight Plan Direct Routings (DCT) established to facilitate circumnavigation of the DA.
- A.2.6.2 Scottish Control (Prestwick) Tay.
- A.2.6.2.1 Flights between EGNT/NV and EGPD.
- A.2.6.2.1.1 All flights operating between EGNT/NV and EGPD shall be routed via: P600 N601 Y96.
- A.2.6.3 Scottish Control (Prestwick) Tyne.
- A.2.6.3.1 Scottish Control (Prestwick) and London Information (Swanwick) shall provide a Danger Area Activity Information Service (DAAIS) for EGDXXX.
- A.2.7 Air and Space Warfare Centre / 29 Squadron.
- A.2.7.1 As the Danger Area Airspace Manager (DAAM) the ASWC / 29 Sqn, in addition to providing all participants with training and sortie objectives, shall ensure that:
- A.2.7.2 The requirements set out in Appendix C of CAP 740 and the CAA's Danger Area and Temporary Danger Area Policy are complied with. Specifically noting the requirement to ensure that processes are in place for the purpose of safeguarding the airspace within and in the vicinity of the DA by ensuring that activities can be wholly contained within the DA.
- A.2.7.3 A robust Ingress and Egress plan for all participants is devised and that Military ATS providers are appropriately manned to facilitate the safe arrival and departure of air assets into and out of the DA.
- A.2.7.4 That all participants are fully briefed on the airspace volume to be used as well as the presence of permanent CAS structures, Free Route Airspace and Upper Routes that surround the DA.
- A.2.7.5 That all participants have sufficient mapping / overlays relevant to their platform depicting the airspace construct.
- A.2.7.6 That all participants have sufficient fuel reserves to effect a safe recovery without the need to transit the Newcastle CTA/Z.
- A.2.7.7 That any departure from the DA into CAS is appropriately coordinated between ATS providers to ensure the safety of both OAT and GAT is assured.
- A.2.8 Additional Areas.
- A.2.8.1 In addition to the EGDXXX, additional exercise areas are available for activities such as Air-Air Refuelling (AAR), Intelligence, Surveillance, Targeting, & Reconnaissance (ISTAR) aircraft and Rotary Wing aircraft. Where these activities take place below FL245 coordination processes will be conducted with reference to the applicable airspace rules:
 - Between FL195 FL245 outwith the published hours of TRA activation Class C rules
 - Between FL195 FL245 during the published hours of TRA activation Class G rules adopted (Class C airspace)
 - Below FL195 Class G rules

- A.2.8.2 For activities above FL245, normal coordination processes, including the granting of tactical Non-Deviating Status, will be conducted between military agencies and Scottish Control (Prestwick).
- A.2.9 Coordination Responsibilities Between Air Traffic Service Providers.
- A.2.9.1 As detailed within the UK AIP (ENR 1.3 and 2.2) both Free Route Airspace and the North Sea Reduced Coordination Area are defined as permanently established Reduced Coordination Areas for the purposes of defining coordination responsibilities between Civil and Military Air Traffic Service providers. Outside of EGDXXX when active, such principles shall be applied at all times where appropriate.
- A.3 ATS Provision to Aircraft Operating to and From Newcastle and Teesside.
- A.3.1 Requirement for ATS Provision.
- A.3.1.1 As a condition of acceptance of activation of EGDXXX and to ensure continued ATS provision for aircraft operating to / from Newcastle (EGNT) and Teesside (EGNV) via the Copenhagen FIR, 78 Sqn, Swanwick (Military) will provide services to such aircraft as set out in paragraph A.3.1.2.
- A.3.1.2 78 Sqn, Swanwick (Military) shall ensure that prioritisation is afforded to such ATS provision and appropriate staffing levels made available during EGDXXX activation periods to perform this function.
- A.3.2 Condition of EGDXXX Activation.
- A.3.2.1 Confirmation of availability of ATS provision shall be provided by 78 Sqn, Swanwick (Military) to the Scottish Control (Prestwick) Operations Supervisor (OS) at D-1. Should 78 Sqn, Swanwick (Military) be unable to work affected traffic the Scottish Control (Prestwick) OS, shall initiate EGDXXX cancellation via the UK AMC and inform the ASWC / 29 Sqn of the reason.
- A.3.3 ATS Provision Procedures.
- A.3.3.1 Inbound EGNT and NV Arrivals Via UL975 (BAZNA-IDDEC-TOWTE-NATEB).
- A.3.3.1.1 Upon receipt of the ACT message from the Copenhagen ACC via ROPAL for affected traffic; the Scottish Control (Prestwick) Humber Controller shall verbally pre-note 78 Sqn, Swanwick (Military) North East Sector providing confirmation of the callsign of the aircraft and the estimated time for ROPAL.
- A.3.3.1.2 78 Sqn, Swanwick (Military) North East Sector will provide a discrete SSR Code allocation and frequency to transfer the aircraft to.
- A.3.3.1.3 Upon transfer of control from Copenhagen ACC, the Scottish Control (Prestwick) Humber Controller shall:
 - a. Route aircraft direct BAZNA.
 - b. When safe to do so instruct the aircraft to descend to FL260.
 - Apply the 78 Sqn, Swanwick (Military) allocated SSR Code and transfer the aircraft to the assigned frequency.
 - d. Aircraft shall only be silently transferred to 78 Sqn, Swanwick (Military) if free from coordination and released for further descent.
- A.3.3.1.4 Upon receipt of the estimate time for ROPAL the 78 Sqn, Swanwick (Military) North East Sector shall provide a pre-note to either EGNT or EGNV and agree a level for transfer as well as SSR code and frequency changes required by EGNT or EGNV.

- A.3.3.1.5 Upon transfer of traffic from Scottish Control (Prestwick) Humber Sector, 78 Sqn, Swanwick (Military) North East Sector shall route traffic via IDDEC TOWTE as required, descending such traffic to the level agreed with EGNT or EGNV.
- A.3.3.1.6 Once within 40nm of the respective airfield, 78 Sqn, Swanwick (Military) North East Sector shall:
 - a. Apply the required SSR Code and transfer the aircraft to the assigned frequency.
 - b. Aircraft shall only be silently transferred if free from coordination / confliction and released for further descent.
- A.3.3.2 Outbound EGNT and NV Departures via UL975 (NATEB-TOWTE-ANMAZ-BAZNA)
- A.3.3.2.1 Upon aircraft start EGNT / EGNV shall:
 - a. Pre-note Scottish Control (Prestwick) Scotland Upper Support who shall activate the Flight Plan and provide CCAMS SSR Code.
 - b. Provide a pre-note to 78 Sqn, Swanwick (Military) North East Sector inclusive of callsign and CCAMS SSR Code.
 - c. 78 Sqn, Swanwick (Military) will, provide EGNT / EGNV with a discrete SSR Code and frequency for transfer as well as an initial climb level.
- A.3.3.2.2 Upon aircraft departure EGNT / EGNV shall; route the aircraft direct TOWTE and transfer the aircraft to 78 Sqn, Swanwick (Military) on the assigned frequency climbing to the level agreed in the pre-note.
 - a. Aircraft shall only be silently transferred if free from coordination / confliction and released for further climb to the agreed level.
- A.3.3.2.3 Upon receipt of the aircraft, 78 Sqn, Swanwick (Military) North East Sector will:
 - a. Route the aircraft direct BAZNA and climb the aircraft to FL250.
 - b. Apply the CCAMS SSR Code and effect a verbal handover to Humber.
- A.3.3.2.4 Upon receipt of the aircraft, Scottish Control (Prestwick) Humber Sector will:
 - a. Route the aircraft direct BAZNA direct ROPAL and climb the aircraft to its RFL when safe to do so.
 - b. Ensure acceptance of the ACT message by the Copenhagen ACC or effect verbal coordination as required.
 - c. Effect transfer of control to Copenhagen ACC in accordance with extant procedures.

A.4 Aircraft Equipment

A.4.1 All participants shall have sufficient mapping / overlays relevant to their platform depicting the airspace construct.

A.5 Radio Failure

A.5.1 No Specific Procedures.

A.6 Emergencies

A.6.1 Emergency Penetration of EGDXXX

- A.6.1.1 Irrespective of EGDXXX activity status, Scottish Control (Prestwick), Newcastle ATC and 78 Sqn, Swanwick (Military) reserve the right to enter the airspace with any aircraft in emergency. GAT under the control of Scottish Control (Prestwick) or Newcastle ATC shall be instructed to squawk 7500, 7600, or 7700 as appropriate.
- A.6.1.2 Scottish Control (Prestwick) Sector controllers shall advise the Scottish Control (Prestwick) GS Scotland Upper, Scottish Control (Prestwick) GS Scotland Lower, or the Scottish Control (Prestwick) OS, who will inform 78 Sqn, Swanwick (Military) Sup and ASACS organisations of the intention to enter the DA, along with the pilot intentions. The same principles also apply to Newcastle ATC in respect of notification.

ANNEX B

TELEPHONE COMMUNICATIONS

Effective: [Annex B]

| Organisation | Telephone Number |
|--|------------------|
| Scottish Control (Prestwick) Watch Supervisor | 01294 655300 |
| Scottish Control (Prestwick) Group Supervisor Scotland Upper | 01294 655210 |
| Scottish Control (Prestwick) Group Supervisor Scotland Lower | 01294 655220 |
| Scottish Control (Prestwick) Scotland Upper Support | 01294 655311 |
| UK AMC (CAM) | 01489 612450 |
| UK AMC (MAM) | 01489 612494 |
| MAMC | 01489 612495 |
| 78 Sqn, Swanwick (Military) North Supervisor | 01489 612943 |
| 78 Sqn, Swanwick (Military) West Supervisor | 01489 612417 |
| CRC Boulmer | 01665 572311 |
| 92 Sqn, Air and Space Warfare Centre (ASWC) | 01522 72 8532 |
| 29 Squadron, RAF Coningsby | 01526 346351 |
| Newcastle International Airport ATC | 0191 214 3251 |
| Teesside International Airport ATC | 01325 331020 |

ANNEX C

ACRONYMS AND DEFINITIONS

Effective: [Annex C]

| ACRONYM | DEFINITION |
|---------|--|
| AAA-AR | Airspace, Air Traffic Management & Aerodromes, Airspace Regulation |
| AAR | Air to Air Refuelling |
| ADPF | Air Defence Priority Flight |
| AEW&C | Airborne Early Warning and Control |
| AFTN | Aeronautical Fixed Communication Network |
| AMC | Airspace Management Cell |
| ASACS | Air Surveillance and Control System |
| ATOTN | Air Traffic Operational Telephone Network |
| ATC | Air Traffic Control |
| ATS | Air Traffic Services |
| AUP | Airspace Utilisation Plan |
| BS | Basic Service |
| CAM | Civil Airspace Manager |
| CFP | Cleared Flight Path |
| CRC | Control and Reporting Centre |
| СТА | Control Area |
| CTR | Control Zone |
| D&D | Distress and Diversion |
| DA | Danger Area |
| DAAIS | Danger Area Activity Information Service |
| DAAM | Danger Area Airspace Manager |

| DAATM | Defence Airspace and Air Traffic Management |
|--------|--|
| DCT | Flight Plan Direct Routings |
| DS | Deconfliction Service |
| DTS | Duty Technical Support |
| EDDUS | Electronic Data Display Update System |
| EUCARF | European Central Altitude Reservation Facility |
| FA | Fighter Allocator |
| FBZ | Flight Planning Buffer Zone |
| FIR | Flight Information Region |
| FJA | Fast Jet Area |
| FRA | Free Route Airspace |
| | A specified airspace within which users may freely plan a route between a defined entry point and a defined exit point, with the possibility to route via intermediate (published or unpublished) points, without reference to the ATS route network, subject to airspace availability. Within this airspace, flights remain subject to air traffic control. |
| GAT | General Air Traffic |
| | All flights conducted in accordance with the rules and procedures of ICAO and/or the national civil aviation regulations and legislation. Note. GAT can include military flights for which ICAO rules and procedures satisfy entirely their operational requirements. |
| GPTN | General Purpose Telephone Network |
| GS | Group Supervisor |
| IFR | Instrument Flight Rules |
| ICAO | International Civil Aviation Organisation |
| ISTAR | Intelligence, Surveillance, Targeting, & Reconnaissance |
| iTEC | Interoperability through European Collaboration |
| L3M | Level 3 Management |
| MAM | Military Airspace Manager |
| MAMC | Military Airspace Management Cell |

| MDA | Managed Danger Area |
|-------|--|
| NAS | National Airspace System |
| NATO | North Atlantic Treaty Organisation |
| NATS | National Air Traffic Services |
| OAT | Operational Air Traffic |
| | All flights which do not comply with the provisions stated for GAT and for which rules and procedures have been specified by appropriate authorities. Note. OAT can include civil flights such as test-flights, which require some deviation from ICAO rules to satisfy their operational requirements. |
| ORRD | Onward Routed Radar Data |
| PC | Prestwick Centre |
| QRA | Quick Reaction Alert |
| RCA | Reduced Coordination Area |
| | A portion of airspace of defined dimensions within which GAT is permitted to fly 'off-route' without requiring controllers of GAT flights to initiate coordination with controllers of OAT flights. (CAP 1430 - EUROCONTROL Airspace Management (ASM) Handbook) Note. The definition of this type of airspace formalises existing UK procedures for off route GAT in periods of low traffic intensity or in specific areas agreed between civil and military units at ACCs. |
| RCS | Radar Control Service |
| RVSM | Reduced Vertical Separation Minima |
| Sqn | Squadron |
| TDA | Temporary Danger Area |
| TMA | Terminal Control Area |
| TS | Traffic Service |
| UIR | Upper Flight Information Region |
| USAFE | United States Air Force (Expeditionary) |
| UUP | Updated (Airspace) Utilisation Plan |
| VFR | Visual Flight Rules |

ANNEX D

CHECKLIST

Effective: [Annex D]

| SECTION | EFFECTIVE DATE | REVIEW DUE BY | |
|------------|----------------|-------------------|--|
| Front Part | // | [LoA Review Date] | |
| Annex A | [Annex A] | [LoA Review Date] | |
| Annex B | [Annex B] | [LoA Review Date] | |
| Annex C | [Annex C] | [LoA Review Date] | |
| Annex D | [Annex D] | [LoA Review Date] | |

NATS